CALIFORNIA COASTAL COMMISSION

45 FREMONT, SUITE 2000 SAN FRANCISCO, CA 94105-2219 VOICE (415) 904-5200 FAX (415) 904-5400 TDD (415) 597-5885



W23a

MA-2018-001 (CITY OF NEWPORT BEACH)

July 11, 2018

EXHIBITS

Table of Contents

Exhibit 1-	Map Revision and CCA Section 30613 Permit Jurisdiction Transfer Area Index
Exhibit 2-	Compilation Plat Newport Harbor Yacht Club Newport Beach, Orange County
Exhibit 2.1-	Map revision- Newport Harbor Yacht Club/700 West Bay Avenue
Exhibit 3-	Compilation Plat Harbor Facility Orange County
Exhibit 3.1-	Map revision- US Coast Guard Station/Orange County Harbor Patrol HQ
Exhibit 4-	US Coast Guard Station/Orange County Harbor Patrol HQ
Exhibit 4.1-	US Coast Guard Station/Orange County Harbor Patrol HQ Recommended
	Transfer
Exhibit 5-	Sea Scout Base/OCC School of Sailing & Seamanship
Exhibit 6-	Balboa Bay Club and Resort
Exhibit 6.1-	Balboa Bay Club and Resort Recommended Transfer
Exhibit 7-	Newport Aquatic Center
Exhibit 8-	Post LCP Certification Permit and Appeal Jurisdiction Index Map: County of
	Orange
Exhibit 9-	Revised Post LCP Certification Permit and Appeal Jurisdiction Map: City of
	Newport Beach

Exhibit 1- Map Revision and CCA Section 30613 Permit Jurisdiction Transfer Area Index

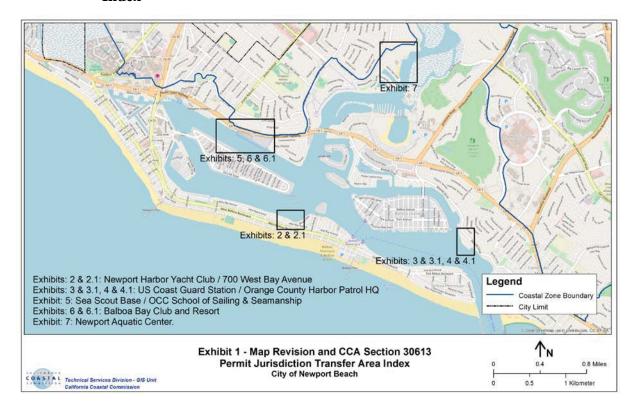


Exhibit 2- Compilation Plat Newport Harbor Yacht Club Newport Beach, Orange County



Exhibit 2.1- Map revision- Newport Harbor Yacht Club/700 West Bay Avenue



Exhibit 3- Compilation Plat Harbor Facility Orange County

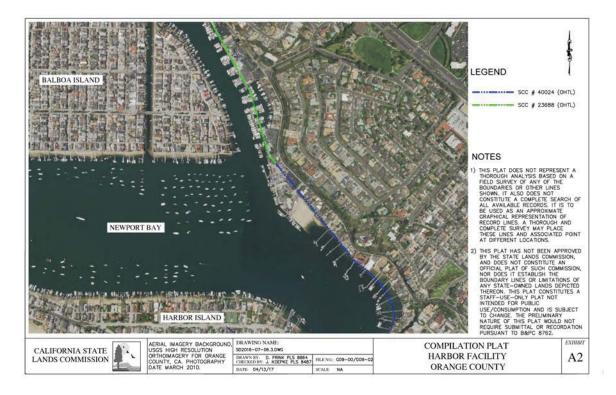


Exhibit 3.1- Map revision- US Coast Guard Station/Orange County Harbor Patrol HQ



Exhibit 4- US Coast Guard Station/Orange County Harbor Patrol HQ



Exhibit 4.1- US Coast Guard Station/Orange County Harbor Patrol HQ Recommended Transfer Area




Exhibit 5- Sea Scout Base/OCC School of Sailing & Seamanship



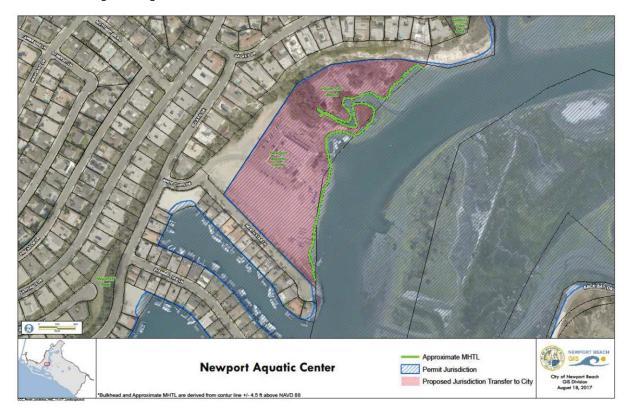
Exhibit 6- Balboa Bay Club and Resort



Exhibit 6.1- Balboa Bay Club and Resort Recommended Transfer Area



Exhibit 7- Newport Aquatic Center



Post LCP Certification Permit and Appeal Jurisdiction Index Map: County of Orange

Cities of: Aliso Viejo, Costa Mesa, Dana Point, Huntington Beach, Irvine, Laguna Beach, Laguna Niguel, Newport Beach, San Clemente, Seal Beach

Index Map



Note 1

The costal zone boundary depicted on this map may have been revised due to legislative amendments and/or minor boundary adjustments approved by the Costal Commission pursuant to Public Resources Code §30103. The digital version of this Costal Zone Boundary dataset (which is a conformad copy that Identifies each segment in which a boundary has changed as a result of legislative changes and/or minor boundary adjustments.

Note 2

The costal zone boundary shown on this map is based on a digital version of the boundary depicted on maps adopted by the California Costal Commission pursua to §30103(b) of the California Costal Act of 1976 (California Public Resource Code §30000 et seq.), and modified from time to time by legislative amendment and Minor Boundary Adjustments. Both this depicted boundary and the digital versio of this data represent conformed copies of the original adopted boundary and reflect subsequent legislative and Costal Commission changes. In addition to the seaward to the State's outer limit of jurisdictions.

Under the provisions of §304(a) of the federal Coastal Zone Management Act of 1972, as amended, "excluded from the coastal zone are lands the use of which is belaw subject solely to the discretion of or which is held in trust by the federal government, its officers or agents."

Under the provisions of §30008 of the California Coastal Act as amended in 1978, within federal lands excluded from the coastal zone pursuant to the federal Coastal Zone Management Act of 1972, the State of California shall, consistent with applicable federal and state laws, continue to exercise the full range of powers, rights, and privileges it now possesses or which may be granted.*

Note 3

This map has been prepared to show where the California Coastal Commission retain post-LCP certification permit and appeal jurisdiction pursuant to P.R.C. §305 (910), an post-LCP certification permit and appeal jurisdiction pursuant to P.R.C. §305 (910), and (910). It geneticants properly the present properly produced to P.R.C. §3050(910), 910(91), and (910). It geneticants properly produced to P.R.C. §3050(910), 910(91), and (910). It geneticants properly produced to P.R.C. §3050(910), 910(91), and (910). The produced produced to P.R.C. §3050(910), 910(91), and (910), 910(91), 910



Permit Jurisdiction

This area includes tidelands, submerged lands, and lands that are subject to the public trust or were subject to the public trust at any time.

Appeal Jurisdiction

This area includes lands between the sea and the designated first public road paralleling the sea or within 300 feet of the inland extent of any beach or of the mean high ide line if there is no beach, whichever is the greater distance. Also included are lands within 100 feet of streams and wetlands and lands within 300 feet of the seaward face of any coastal bluff.

First Public Road
First Public Road 14 CCR 13577(i)(2)
100 Feet from Stream Top of Bank
100 Feet from Wetland Extent
300 Feet from Top of Coastal Bluff
300 Feet from Inland Extent of Beach
300 Feet from Mean High Tide Line
Appeal Jurisdiction (P.R.C. §30613)

Areas of Deferred Certification (ADC)

Development in this area remains subject to Coastal Commission original permit jurisdiction

Certified Coastal Long Range Development Plan

Development in this area either remains subject to Coastal Commission review and approval, or Coastal Commission review of projects approved under a Long Range Development Plan.

Coastal Zone Boundary

City Boundary

Note 4

The Appeal Jurisdiction shown on this map may include areas adjacent to streams depicted on the corresponding USGS 7.5 minute quadrangle maps that have been channelized or otherwise altered. Pursuant to 14 C.C.R. \$13577(a) . channelized streams not having significant habitat value should not be considered as a basis for delineating stream appeal jurisdiction.

Note 5

In addition to the geographic areas of appeal jurisdiction depicted hereon, the following types of development are appealable throughout the coastal zone pursuant to P.R.C. §30603 (a)(4) and (a)(5):

- Any development approved by a county that is not designated as a principal permitted use under zoning approved pursuant to the applicable Local Coastal Program.
- 2. Any development that constitutes a major public works project or a major energy facility

Note 6

In some areas individual parcels of land may be bisected by the appeal jurisdiction boundary. All development proposed comparisons in the property of the proposed partly on the portion of the parcel that forms the basis for geographic appeal jurisdiction, and partly on the maintenance of the proposed partly on the protion of the parcel that forms the basis for geographic appeal jurisdiction, and partly on the remainder of the parcel, and the Commission decides to heat the appeal, then the Commission feeded to heat the appeal, then the Commission feeded to heat the appear to the print of the proposed period for providing all the development that was approved period for providing the providing that the development that was provided to the providing that the development that was provided to the providing that the providin

Note 7

The boundaries shown on this map are not to be used for establishing or depicting State ownership boundaries or granted tide lands and are to be used in reference to the Coastal Commission's Post LFO Certification Permit and Appeal Commission's Post LFO Certification Permit and Appeal Commission of the Commission of

Note 8

Development on Federal Lands requires a Coastal Commission Coastal Development Permit or federal consistency certification or determination.



Exhibit 8 MA-2018-001

