
Wayfinding Program Approved by City Council on 10/28/2014



WAYFINDING RESEARCH





EXISTING LOGOS







SHEET 3


















ENTRY GATEWAY LOCATION



ENTRY GATEWAY DAYTIME




ENTRY GATEWAY NIGHTTIME




ENTRY GATEWAY

BALBOA VILLAGE SKETCHES 6/26/14

SHEET 14



ENTRY GATEWAY









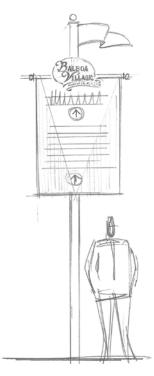
DIRECTIONAL SIGN




EXISTING DIRECTIONAL SIGN

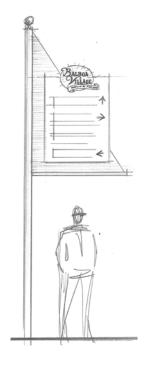


DIRECTIONAL SIGN










DIRECTIONAL SIGN





POLE SIGN LOCATION




POLE SIGN



ENTRY GATEWAY AT FERRY LANDING



EXISTING ENTRY GATEWAY AT FERRY LANDING



ENTRY GATEWAY AT FERRY LANDING



ENTRY MONUMENT WITH ELECTRONIC MESSAGE BOARD

BALBOA VILLAGE SKETCHES 6/26/14

SHEET 29



EXISTING LOGO & ENTRY MONUMENT



ENTRY MONUMENT WITH ELECTRONIC MESSAGE BOARD

BALBOA VILLAGE SKETCHES 6/26/14

SHEET 31



DIRECTORY / KIOSK



EXISTING LOCATION DIRECTORY / KIOSK

BALBOA VILLAGE SKETCHES 6/26/14

SHEET 33



DIRECTORY / KIOSK



EXISTING LOCATION DIRECTORY / KIOSK



DIRECTORY / KIOSK



NO OUTLET SIGN LOCATION



NO OUTLET SIGN