City Council Ad Hoc Redistricting Committee Recommendation

3

6

ก

City Council Study Session February 8, 2022

Community Development Department



Role of Council Ad-Hoc Committee

- Review Census 2020 Data Results and Redistricting Mapping Options Per the City Charter and Fair Maps Act of 2020
- Receive and Consider Public Input
- Report Recommended Map(s) back to City Council for Final Adoption



City Charter Section 1005

- Every 10 Years (following the National Census)
- Council-appointed Redistricting Ad-Hoc Committee
- Districts must be "fair and logical"
- Districts must provide "contiguous and compact territories"
- Districts must provide "fair representation"

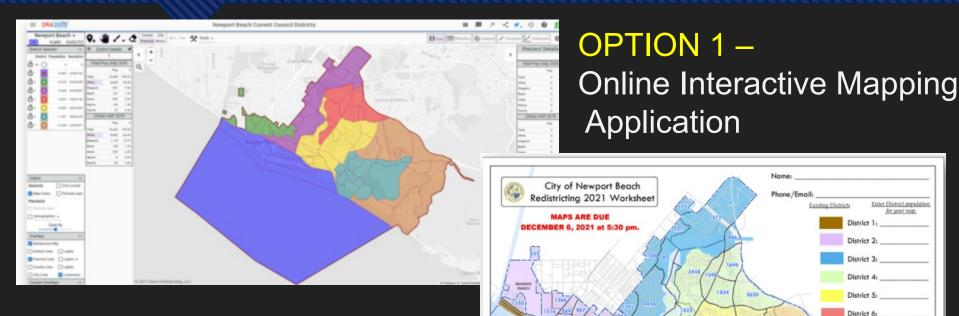


FAIR MAPS Act 2020 (AB 849) Requirements

- Adopt New Maps by April 15, 2022
- Four (4) Public Hearings
- Close to Equal Population Per District
- Geographically Contiguous
- Undivided Neighborhoods & "Communities of Interest"
- Easily Identifiable Boundaries
- Compactness



Public Engagement Mapping Options



astructions

and 12,800 residents

100 Civic Center Drive Newport Beach, CA 92660

Email: CDD@newportbeachca.gov

ach number indicates the total population of that topulation unit[®] area. Each district must have essentially gual population. The population of each of the 7 district

nust be close to 12,191, between approximately 11,600

Please use a thick dark-colored pen to draw your map and fill out your District population totals an the right. You can either email, mail, or hand-deliver to City of Newport Beach Bay 18 C/a Dan Campagnale Popul

Population

487

2410

Community/Neighborhood Boundaries* (Total Population) *Madified from Newport Beach General Plan statistical areas District 7:

Total: 85,338

OPTION 2 – Manually Calculate and Draw District Boundaries



Committee's Recommendation

3

6

7

า



Ad-Hoc Committee's Recommendation

- Bring forth all Fair Map Act 2020 compliant Maps 1, 2, 3
 5, 6, 7, 8 to share with the City Council.
- Strong recommendation to adopt Map 1
- Rebalance Map 3 if possible.

Current Boundary Configuration 2011 - 2021

因

Current Representatives

(Population 11,621)

Brad Avery

(Population 12,208)

Duffy Duffield

Kevin Muldoon

(Population 13,009)

Nogh Blom

(Population 12,331)

Joy Brenner

(Population 11,909)

Will O'Neill

(Peoplation 12.024)

(Population 12,084)

District 1

District 2

District 3

District 4

District 5

District 6

District 7

Election Years:

2010 Population Estimate: * 85,186

* Population compiled from 2010 Census Data

City Boundary (Effective March 19, 2013)

Districts 1, 3, 4, 6 - November 2022 Districts 2, 5, 7 - November 2024

 85,186 population (Census 2010)

• +/- 12,000 per District

1

3

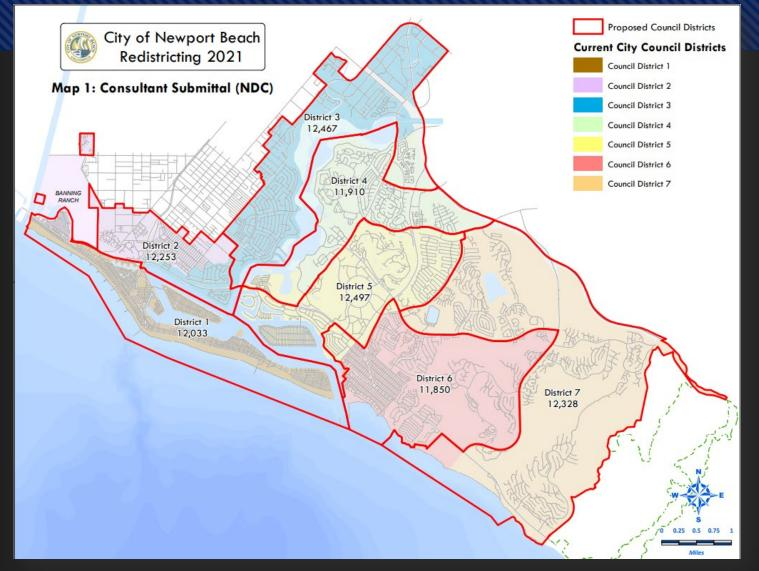
4

6

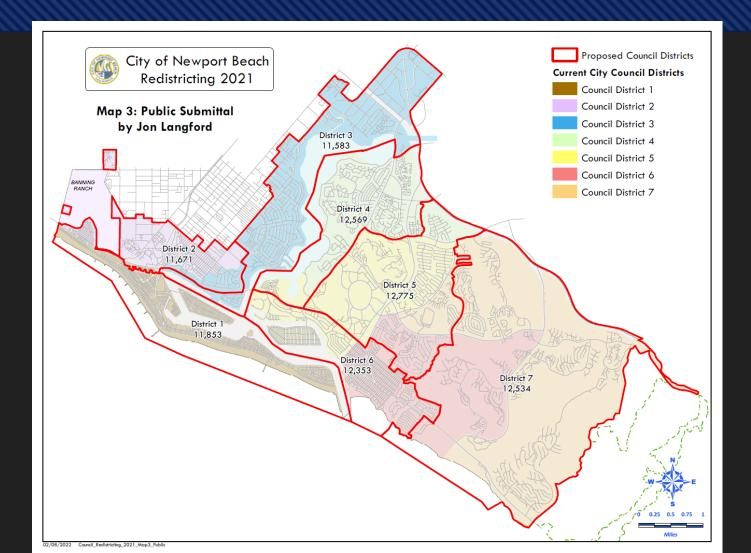
5

7

Map 1 Minimal Changes

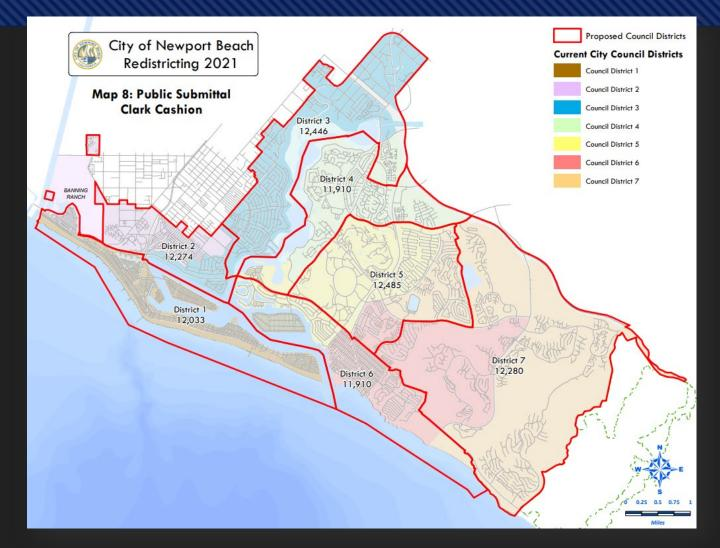


Map 3 10.1% to 9.87% Population-Re-Balanced



Map 8

Balboa Island + Corona del Mar

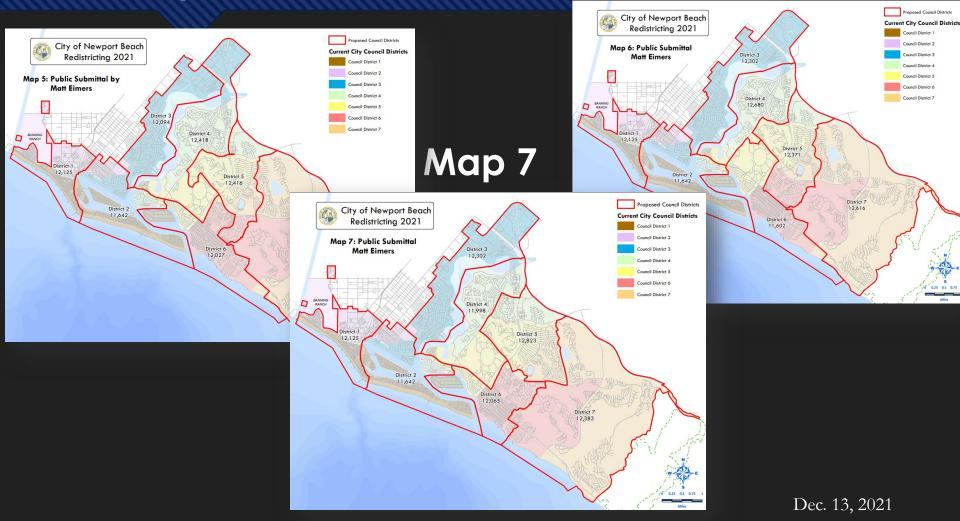




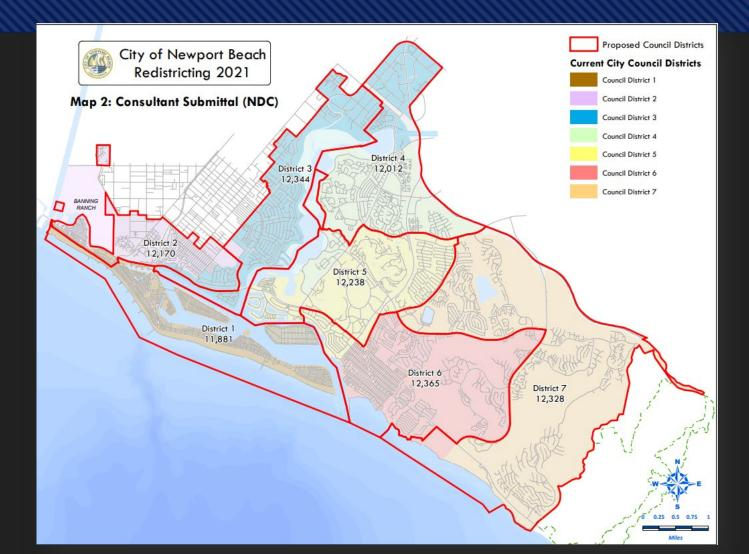
Division at Newport Blvd

Map 5

Map 6



Map 2 Balboa Island + Peninsula



Public Hearing, Discussion, and Next Steps

 Provide direction to Staff to which map to use

• Staff will return with Draft Ordinance to introduce the final map

Thank you Questions?

Community Development Department

Dan Campagnolo, Systems & Administration Manager (949) 644-3231 <u>dcampagnolo@newportbeachca.gov</u>



Justin Levitt, Consultant at National Demographics Inc. (NDC)