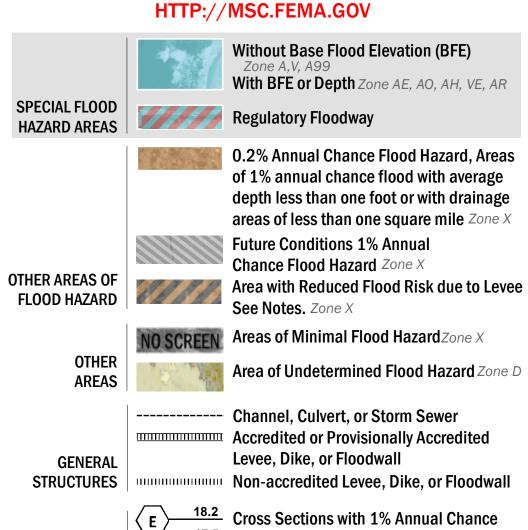


SEE FIS REPORT FOR DETAILED LEGEND AND INDEX MAP FOR FIRM PANEL LAYOUT THE INFORMATION DEPICTED ON THIS MAP AND SUPPORTING **DOCUMENTATION ARE ALSO AVAILABLE IN DIGITAL FORMAT AT** 



17.5 Water Surface Elevation (BFE)

**Coastal Transect Baseline** 

Hydrographic Feature

**Jurisdiction Boundary** 

----- 513 ---- Base Flood Elevation Line (BFE)

Limit of Study

OTHER

**FEATURES** 

**Coastal Transect** 

— - Profile Baseline


For information and questions about this Flood Insurance Rate Map (FIRM), available products associated with this FIRM, including historic versions, the current map date for each FIRM panel, how to order products, or the National Flood Insurance Program (NFIP) in general, please call the FEMA Map Information eXchange at 1-877-FEMA-MAP (1-877-336-2627) or visit the FEMA Flood Map Service Center website at http://msc.fema.gov. Available products may include previously issued Letters of Map Change, a Flood Insurance Study Report, and/or digital versions of this map. Many of these products can be ordered or obtained directly from the website.

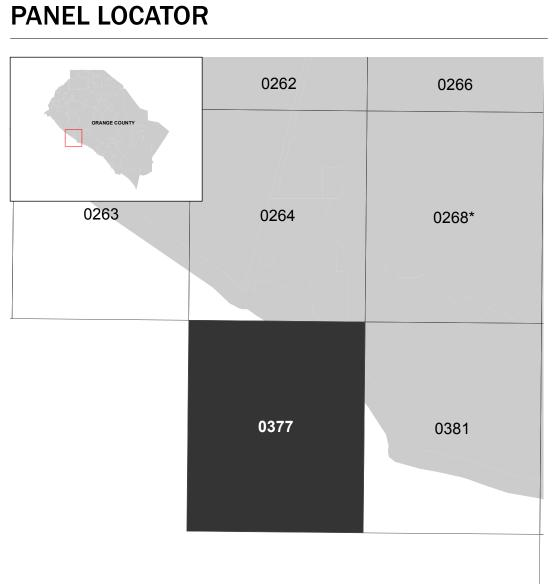
Communities annexing land on adjacent FIRM panels must obtain a current copy of the adjacent panel as well as the current FIRM Index. These may be ordered directly from the Flood Map Service Center at the number listed

For community and countywide map dates refer to the Flood Insurance Study report for this jurisdiction. To determine if flood insurance is available in the community, contact your Insurance agent or call the National

2014 USDA National Agriculture Imagery Program 2014 (NAIP) Imagery.

Flood Insurance Program at 1-800-638-6620. Base Map information shown on this FIRM was derived from multiple sources. Coastal California LiDAR and Digital Imagery dated 2011 was compiled from the Coastal Services Center where available, and it was supplemented with





\* PANEL NOT PRINTED

## National Flood Insurance Program NATIONAL FLOOD INSURANCE PROGRAM FLOOD INSURANCE RATE MAP ORANGE COUNTY, CALIFORNIA And Incorporated Areas PANEL 377 OF 539

**Panel Contains:** NUMBER 060227

COMMUNITY PANEL SUFFIX NEWPORT BEACH, CITY OF ORANGE COUNTY 060212 0377

**REVISED PRELIMINARY** 6/20/2018

> **VERSION NUMBER** 2.3.3.1 **MAP NUMBER** 06059C0377K **MAP REVISED**